EXHIBIT C

LEGAL DESCRIPTION: HALF RIGHT-OF-WAY

Belle Cone Gardens No 1 Subdivision, as recorded in Liber 45, Page 37, Oakland CountyRegister of Deeds, being more particularly described as: The easterly 30 feet of SamuelAve (60 feet wide) north of Alice Ave (now Alsdorf Ave, 86 feet wide).

LEGAL DESCRIPTION: WATER MAIN EASEMENT

Beginning at the southwest corner of Lot #122 in the "Belle Cone Gardens No 1"subdivision, a part of the west 1/2 of Section 33, T.3N., R.11E., Avon Township (now City ofRochester Hills), Oakland County, Michigan, as recorded in Liber 45, Page 37, OaklandCounty Records; thence N83°38'30"W 30.19 feet; thence N00°10'30"W 244.00 feet; thence N88°48'00"E 10.00 feet; thence S00°10'30"E 230.42 feet; thence S83°29'29"E 20.13 feet; thence S00°10'30"E 14.85 feet to the point of beginning.

City of Rochester Hills

Department of Public Services 1000 Rochester Hills Drive Rochester Hills, MI 48309 Ph: 248.656.4640 Sheet Title

LEGAL

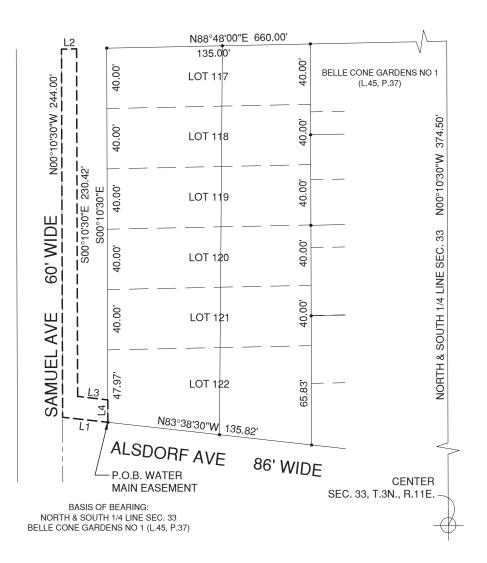
DESCRIPTIONS

Project
SAMUEL AVE ROW VAC.
Date
3/5/2020

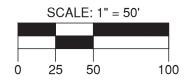
1

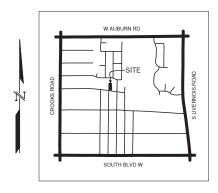
NOT TO SCALE

EXHIBIT D



LINE TABLE		
NO.	BEARING	DISTANCE
1	N83°38'30"W	30.19'
2	N88°48'00"E	10.00'
3	S83°29'29"E	20.13'
4	S00°10'30"E	14.85'





NOT TO SCALE

City of Rochester Hills

Department of Public Services 1000 Rochester Hills Drive Rochester Hills, MI 48309 Ph: 248.656.4640 Sheet Title

WATER MAIN

EASEMENT

City File #

Project	Sheet
SAMUEL AVE ROV	N VAC.
Date	
3/5/2020	
Scale	
1"=50'	