BUDGET OVERVIEW PARKS, FORESTRY, TREE FUND, GREEN SPACE





Department of

PARKS & FORESTRY







PARKS DIVISION RESPONSIBILITIES & DUTIES



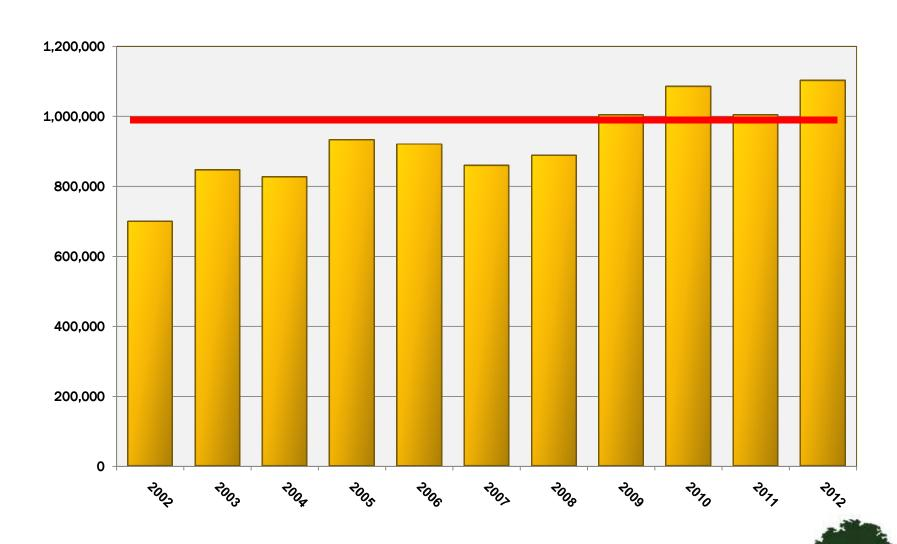




- Responsibilities
- Recreational Opportunities
- Resource Based

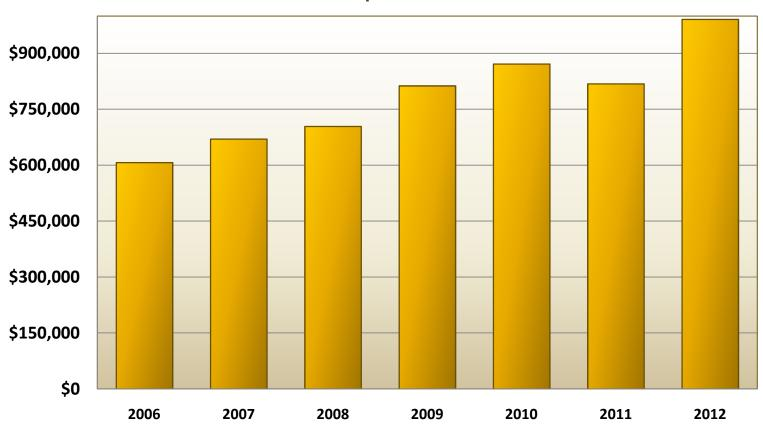


PARK ATTENDANCE 2002-2012



PARKS DEPARTMENT ANNUAL REVENUE

Revenue up 63% since 2006





SPENCER PARK





Carter Lake is popular year round
Park patrons enjoy a clean, safe and
enjoyable park environment close
to home





BLOOMER PARK



Velodrome surface replaced with DNR Passport Grant and volunteer labor

More community events and fundraisers are being held at Bloomer







YATES PARK



The great spring fishing at Yates is drawing more fishermen from surrounding communities in southeast Michigan





CLINTON RIVER





Many more kayak and canoe enthusiasts are using an improved Clinton River for recreation



BORDEN PARK



Continued strong soccer and ball field demand makes a lottery necessary for field usage reservations

More tournaments and special events are being held







MUSEUM



Attendance continues to set records with school groups and a variety of programs, exhibits, and special events

RCS tours to all K-3 grades and 1840's one-room schoolhouse







CALF BARN

\$636,200 in private pledges for the Calf Barn







ENVIRONMENTAL EDUCATION

Based at Rochester Hills Museum at Van Hoosen Farm and other park sites

Monthly programs and outreach to school groups



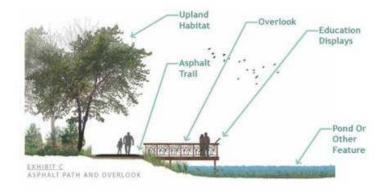


RIVERBEND PARK MASTER PLAN



Educational Displays

EXHIBIT 8
WETLAND BOARDWALK



RIVERBEND PARK MASTER PLAN REPORT FOR ROCHESTER MILLS, MICHIGAN



EXHIBIT B & C



COMMUNITY GARDEN

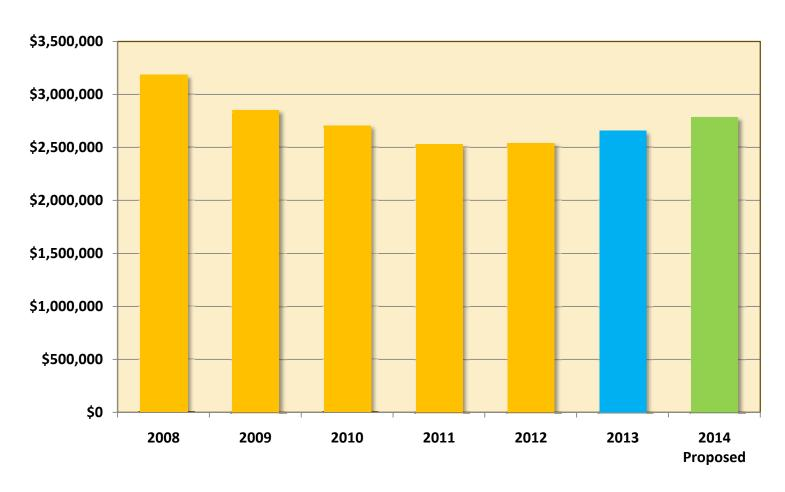








PARKS DEPARTMENT ANNUAL EXPENDITURES





FORESTRY DIVISION

Responsibilities & Duties

- Safety
- Planting
- Quality of Life
- Tree City USA





FORESTRY DIVISION



Pathway Clearance



Clinton River Clearance for Canoes/Kayaks



Street Tree Planting



Storm Damage Cleanup



Arbor Day 2013

FORESTRY DIVISION

Maintenance of 19,225 street trees on:

- 243 miles of subdivision local roads,
- 38 miles of Hamlin, Livernois, Adams, and Walton, and
- all city-owned properties.

Two field rangers for all tree maintenance and 500 to 700 service requests on ROW and city property annually.





TREE FUND

Transfer out of last year's interest earned into General Fund for forestry operations

For planting trees on City ROW or as match for tree planting grants







GREEN SPACE & NATURAL FEATURES FUND

Continue seeking grants

Evaluate and make recommendations on nominated properties

Revise scope of authority to include stewardship of natural features

















