PRELIMINARY SITE PLANS FOR

CAMBRIDGE KNOLL

165 & 185 E. AVON ROAD

CITY OF ROCHESTER HILLS, OAKLAND COUNTY, MICHIGAN

OWNER/APPLICANT/DEVELOPER:

WOLVERINE BUILDING COMPANY 14955 TECHNOLOGY DRIVE SHELBY TOWNSHIP, MICHIGAN 48315 CONTACT: MARK GESUALE PHONE: (586) 421-5729 FAX: (586) 421-5742 EMAIL: MARK@WOLVERINEBUILDINGCOMPANY.COM

CIVIL ENGINEER:

PEA, INC.

2430 ROCHESTER CT, SUITE 100 TROY, MI 48083 CONTACT: JOHN B. THOMPSON, PE PHONE: (248) 689-9090 EXT. 1109 FAX: (248) 689-1044 EMAIL: JTHOMPSON@PEAINC.COM

LANDSCAPE ARCHITECT:

249 PARK ST TROY, MI 48083 CONTACT: RALPH NUNEZ, PLA, CLARB, ASLA PHONE: (248) 224-5740 EMAIL: RALPHNUNEZDESIGN@GMAIL.COM

LEGAL DESCRIPTION

(Per City of Rochester Hills Online Property Search)

PARCEL NO. 15-14-351-020

T3N, R11E, SECTION 14 PART OF SOUTHWEST 1/4 BEG AT POINT DISTANT EAST 1065.88 FEET FROM SOUTHWEST SECTION CORNER, THENCE N00°36'45"E 732.25 FEET, THENCE N89°51'00"E 118.80 FEET, THENCE S00°36'45"W 732.56 FEET THENCE WEST 118.80 FEET TO POINT OF BEGINNING.

SOUTH 732.50 FEET OF SOUTH 1/2 OF SOUTHWEST 1/4, ALSO PART OF SOUTHWEST 1/4 BEG AT PT DIST EAST 1184.68 FEET FROM SOUTHWEST SECTION CORNER, THENCE EAST 19.82 FEET, THENCE NOO°19'00"W

PARKDALE RD UNIVERSITY DR SOUTH ST ¥E. AVON ROAD W. AVON ROAD \SITE SCHOOL ROAD HAMLIN ROAD LOCATION MAP 1"=2,000'

INDEX OF DRAWINGS:

COVER SHEET TOPOGRAPHIC SURVEY PRELIMINARY SITE PLAN PRELIMINARY GRADING PLAN PRELIMINARY UTILITY PLAN PRELIMINARY OPEN SPACE PLAN PRELIMINARY DRAINAGE PLAN PRELIMINARY NOTES AND DETAILS PRELIMINARY NOTES AND DETAILS PRELIMINARY NOTES AND DETAILS


EXISTING TREE SURVEY TREE IMPACT ANALYSIS LANDSCAPE CONCEPT PLAN LANDSCAPE PLANTING PLAN

REPLACEMENT TREE CREDIT PLAN PATHWAY SIGHTLINE, CLEAR ZONE & PLANTING SETBACKS

LA-1.3 SEEDING PLAN LA-1.4 PARKETTE CONCEPT

LA-1.5 AMENITIES LA - 2.0LANDSCAPE PLANTING DETAILS & NOTES

IR-1.0 IRRIGATION IR-1.1 IRRIGATION



3 FULL WORKING DAYS **BEFORE YOU DIG CALI**

Know what's below



PEA, Inc. Troy, MI 48083-1872 t: 248.689.9090 f: 248.689.1044

www.peainc.com

WOLVERINE BUILDING COMPAN COVER SHEET
CAMBRIDGE KNC
F THE SOUTHWEST 1/4 OF SECTION
ROCHESTER HILLS

ORIGINAL ISSUE DATE: AUGUST 6, 2019 PEA JOB NO. 2018-423

SCALE: N.T.S.

CITY FILE #19-033. SECTION 14 DRAWING NUMBER:

NOT FOR CONSTRUCTION XREF: S: PROJECTS\\2018\\2018423\\DWG\\18423\\TOPOBASE.DWG XREF: S: PROJECTS\\\2018\\2018423\\DWG\\CONSTRUCTION\\X\-BASE\-18423.DWG\\XREF: S: PROJECTS\\\2018\\\2018423\\DWG\\CONSTRUCTION\\X\-BASE\-18423.DWG\\XREF: S: PROJECTS\\\2018\\\2018423\\DWG\\CONSTRUCTION\\X\-TBLK\-18423.DWG\\XREF: S: PROJECTS\\\2018\\2018\\\2018\\\2018\\\2018\\\2018\\2018\\\2018\\2

<u>PARCEL NO. 15-14-351-058</u> T3N, R11E, SECTION 14 EAST 148.50 FEET OF WEST 1353 FEET OF 732.20 FEET, THENCE S89°51'00"W 8.16 FEET, THENCE S00°35'45"W 732.56 FEET TO POINT OF BEGINNING.

LEGAL DESCRIPTION

(As surveyed by PEA, Inc.)

COMBINED PARCEL (Parcels 15-14-351-020 & 15-14-351-058)

A parcel of land located in the Southwest 1/4 of Section 14, Town 3 North, Range 11 East, City of Rochester Hills, Oakland County, Michigan, being more particularly described as:

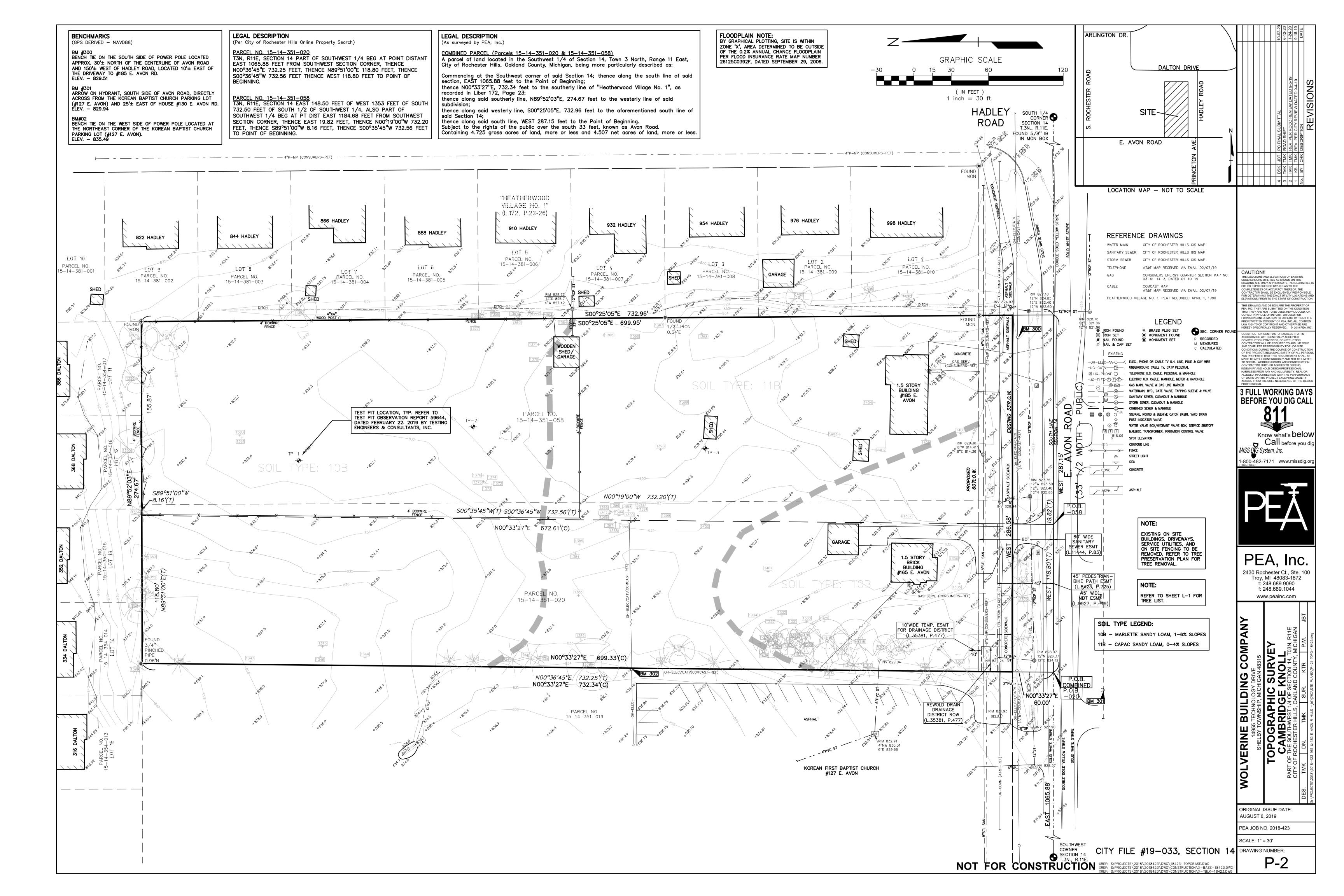
Commencing at the Southwest corner of said Section 14; thence along the south line of said section, EAST 1065.88 feet to the Point of Beginning;

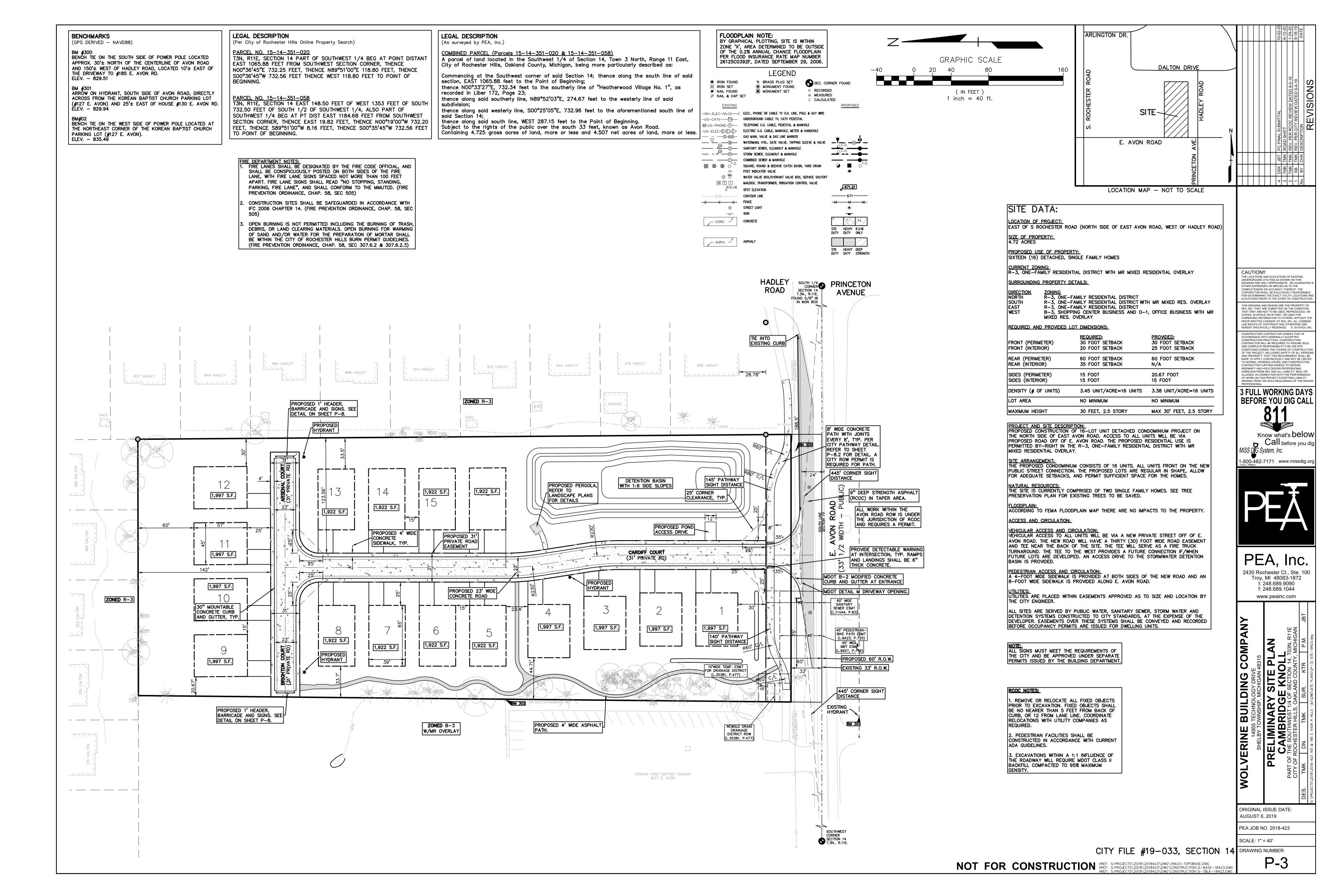
thence N00°33'27"E, 732.34 feet to the southerly line of "Heatherwood Village No. 1", as recorded in Liber 172, Page 23; thence along said southerly line, N89°52'03"E, 274.67 feet to the westerly line of said subdivision;

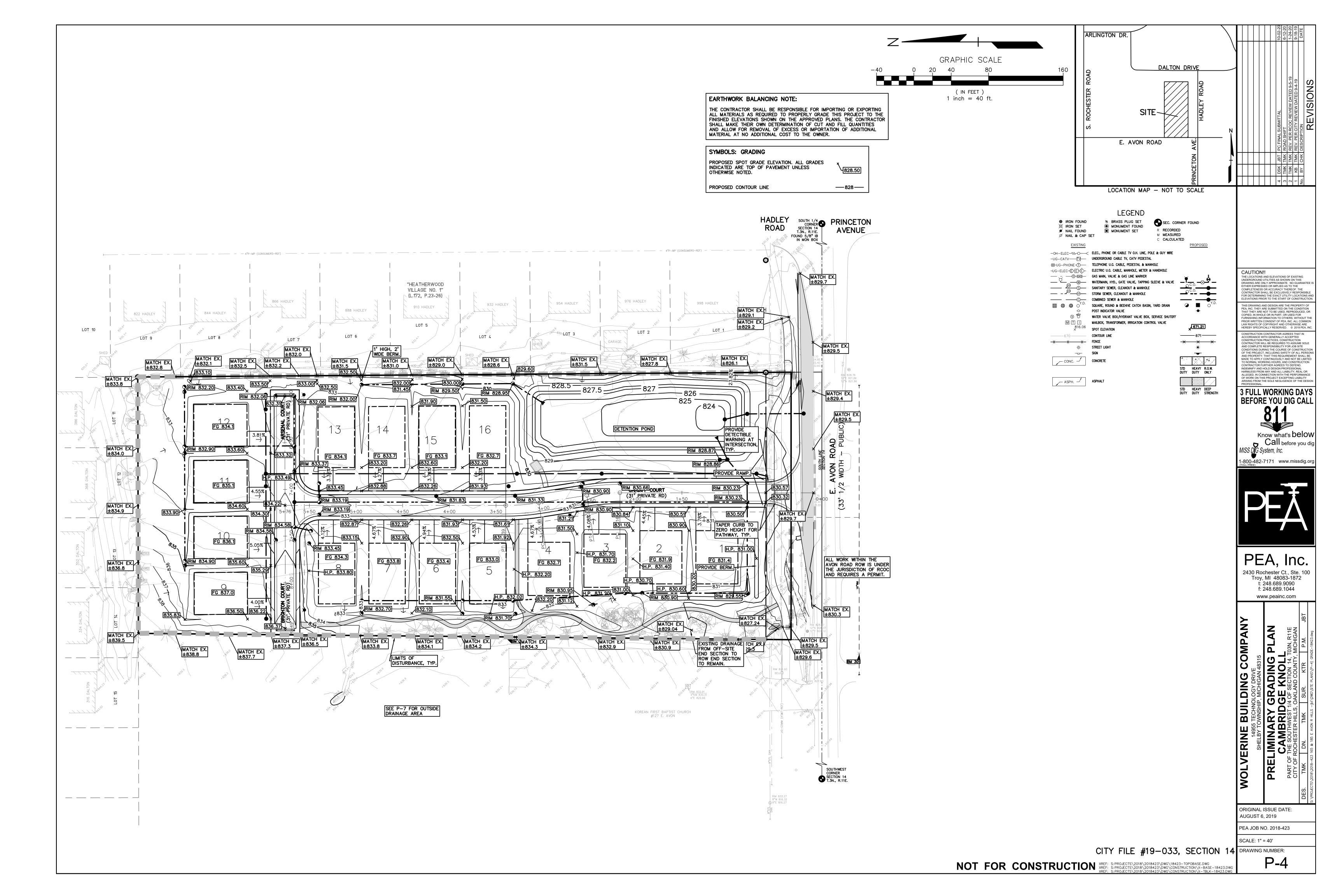
thence along said westerly line, S00°25'05"E, 732.96 feet to the aforementioned south line of said Section 14; thence along said south line, WEST 287.15 feet to the Point of Beginning.

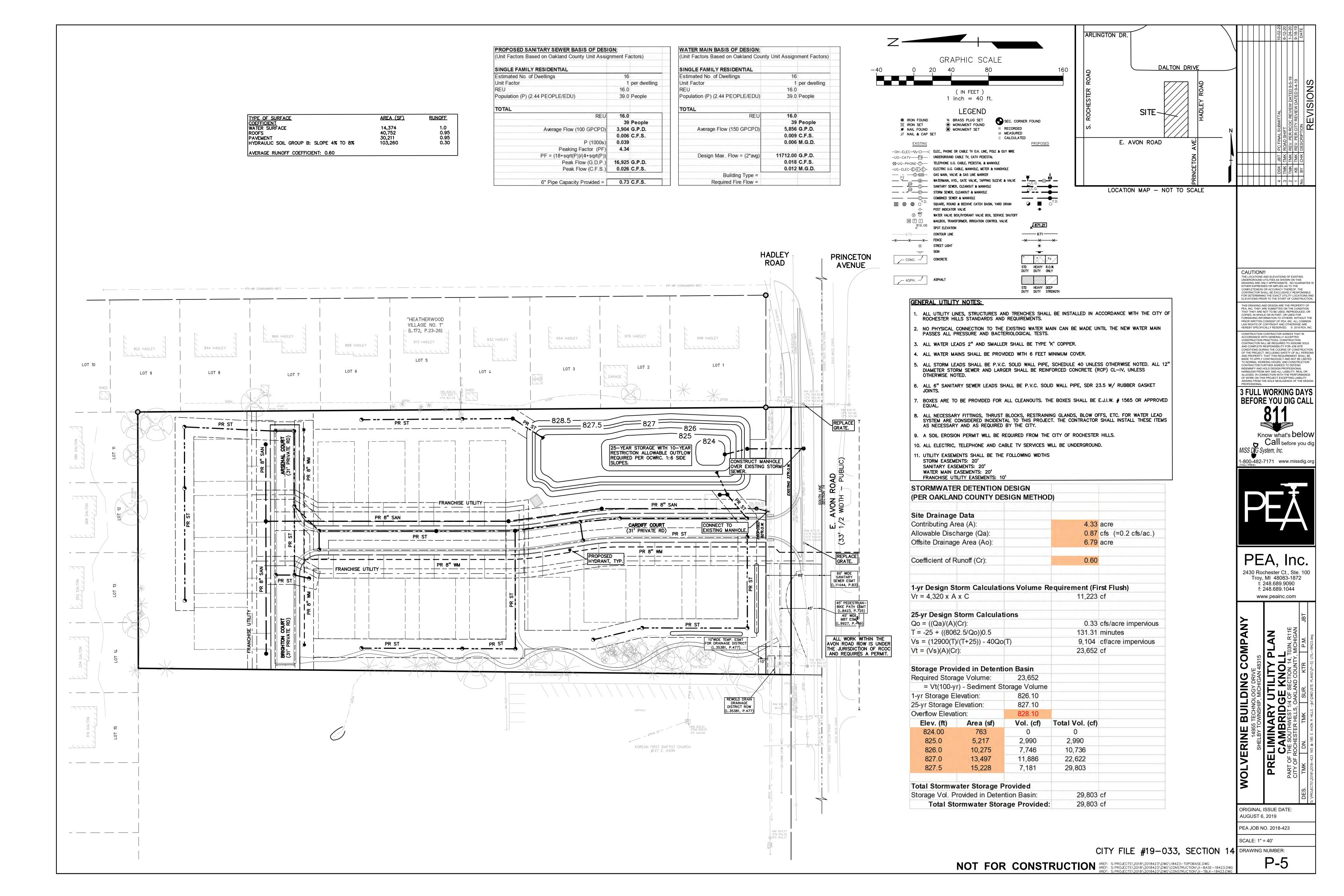
Subject to the rights of the public over the south 33 feet, known as Avon Road.

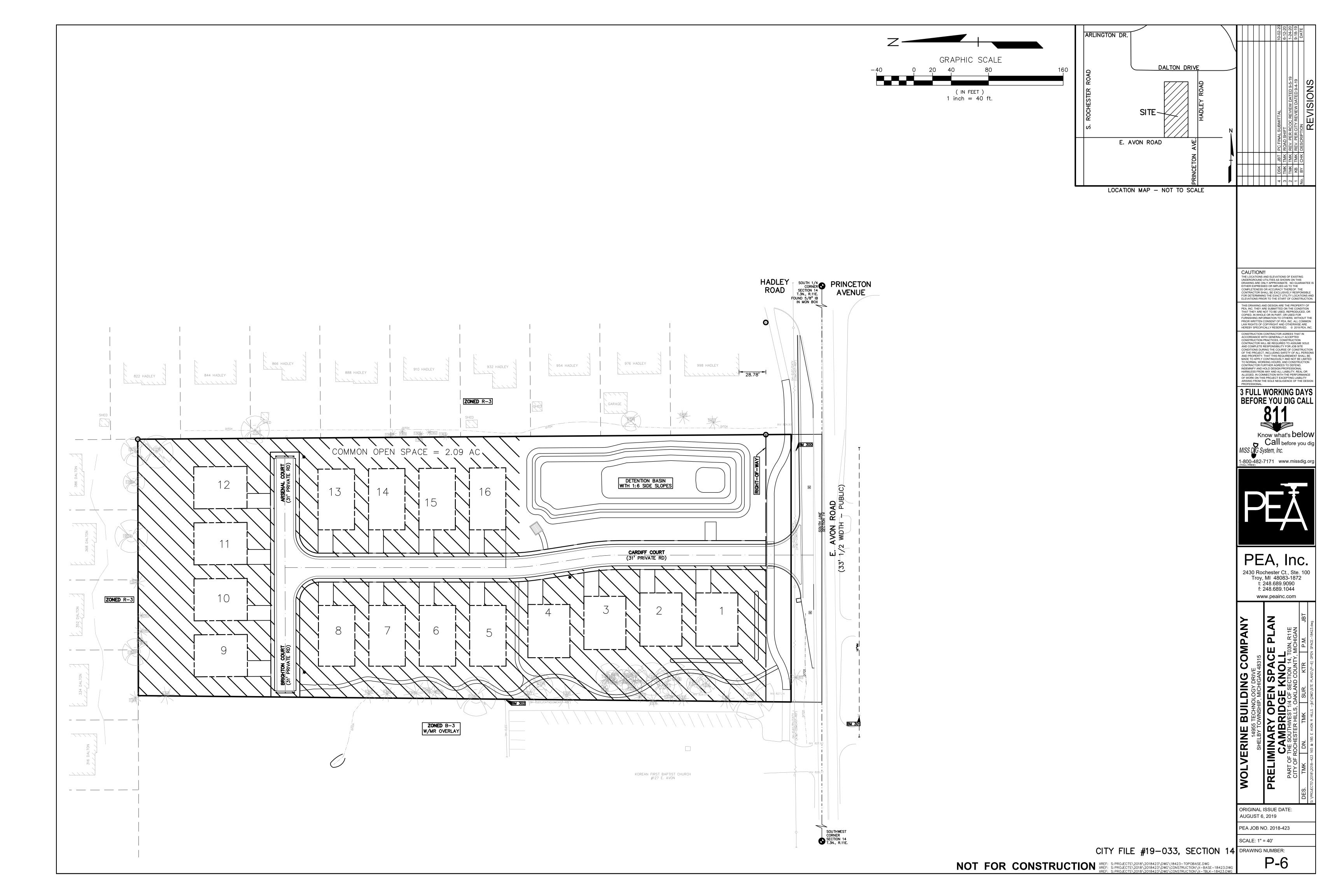
Containing 4.725 gross acres of land, more or less and 4.507 net acres of land, more or less.

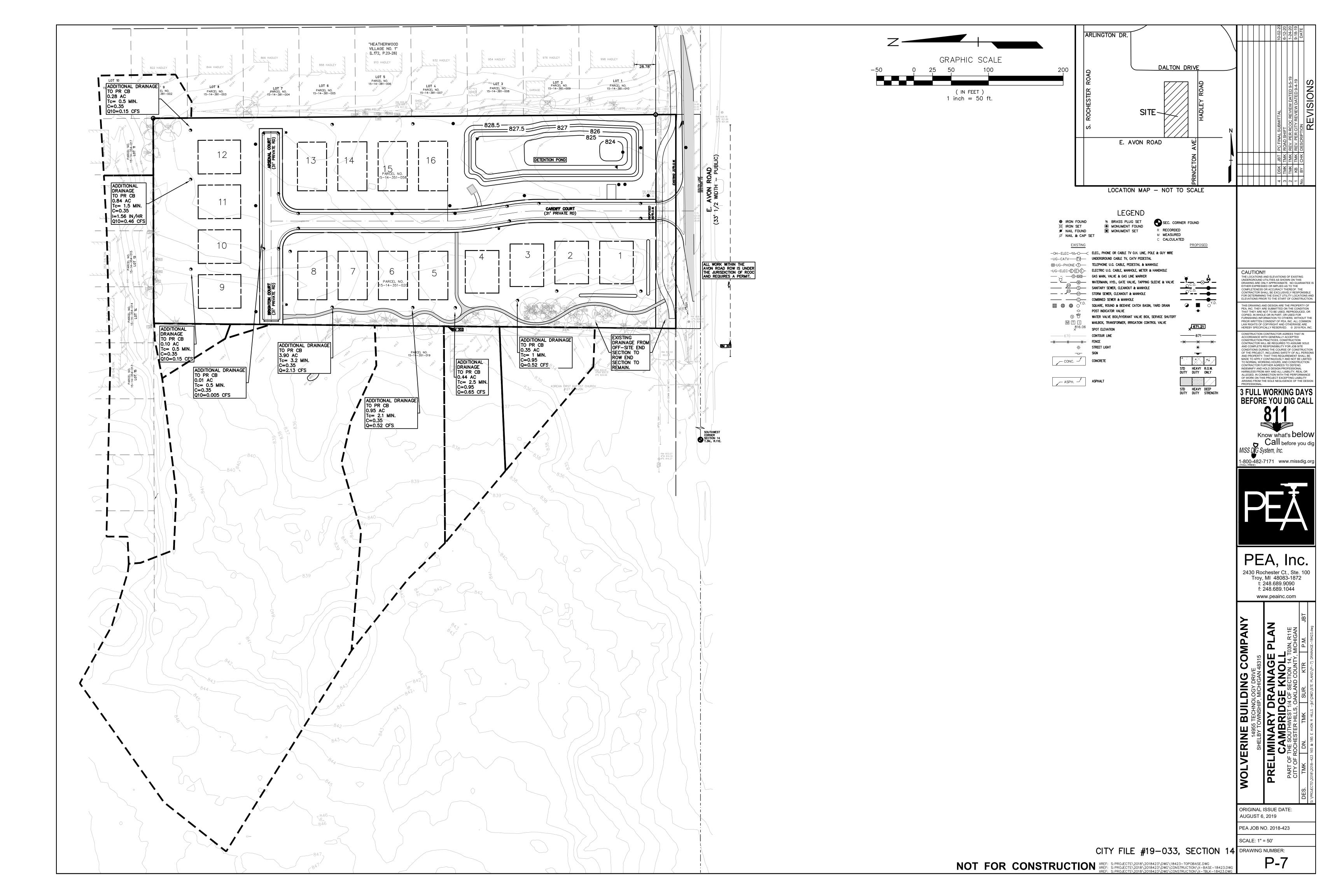


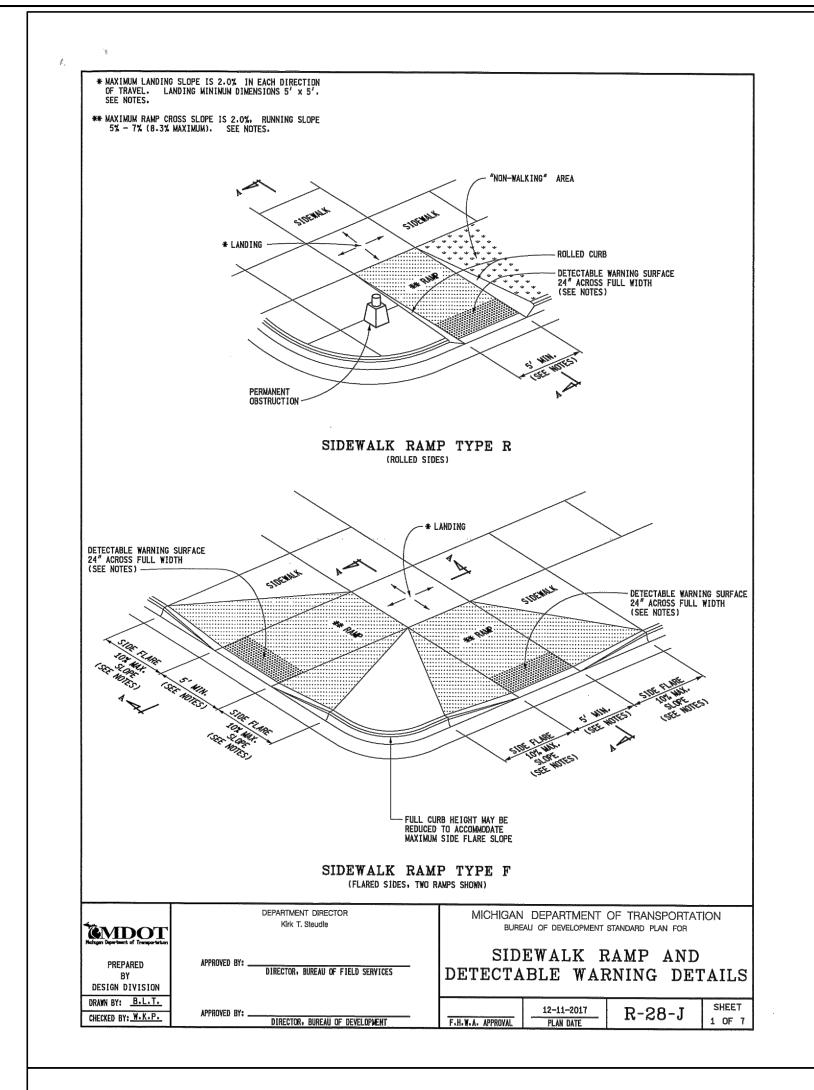


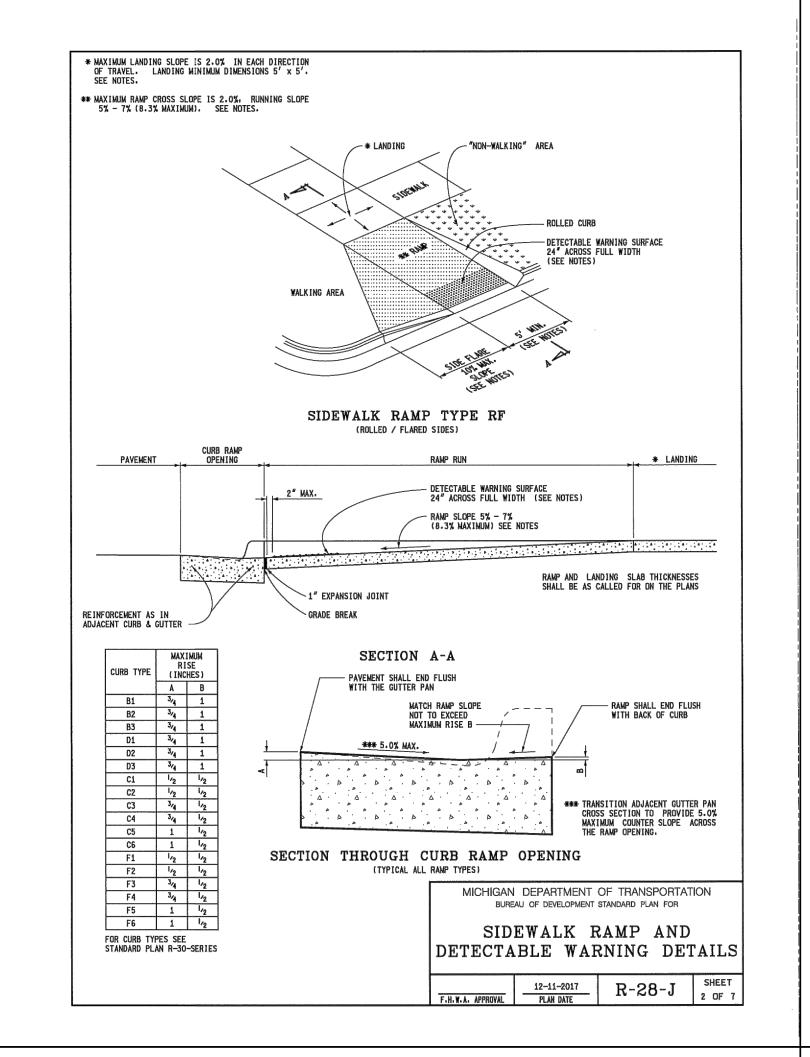


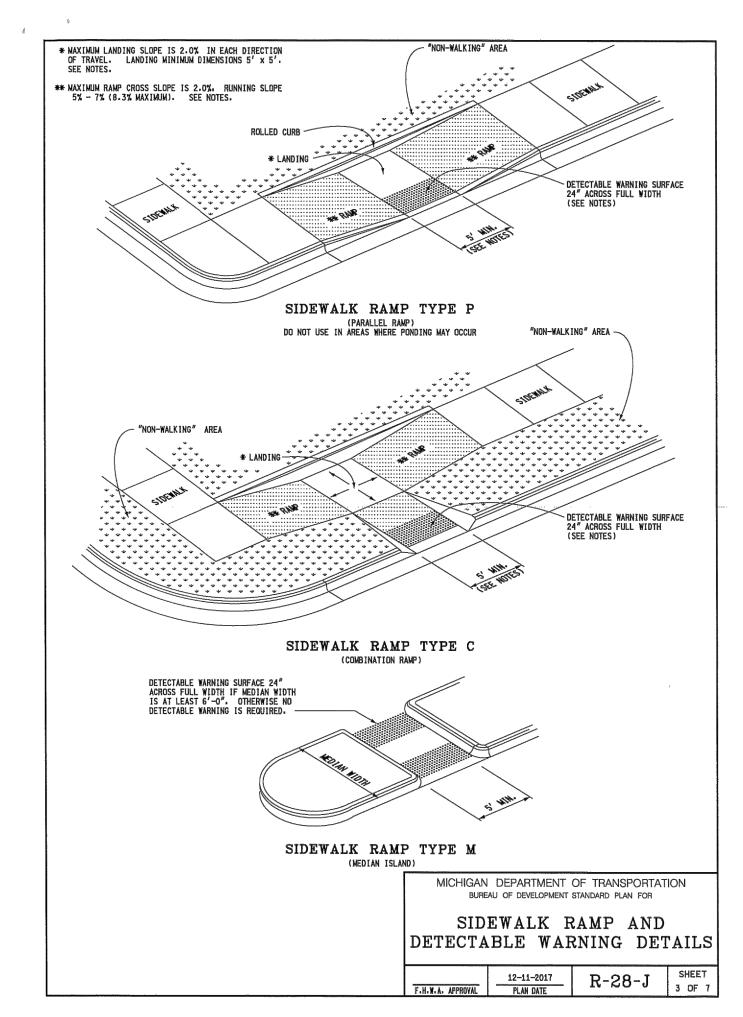


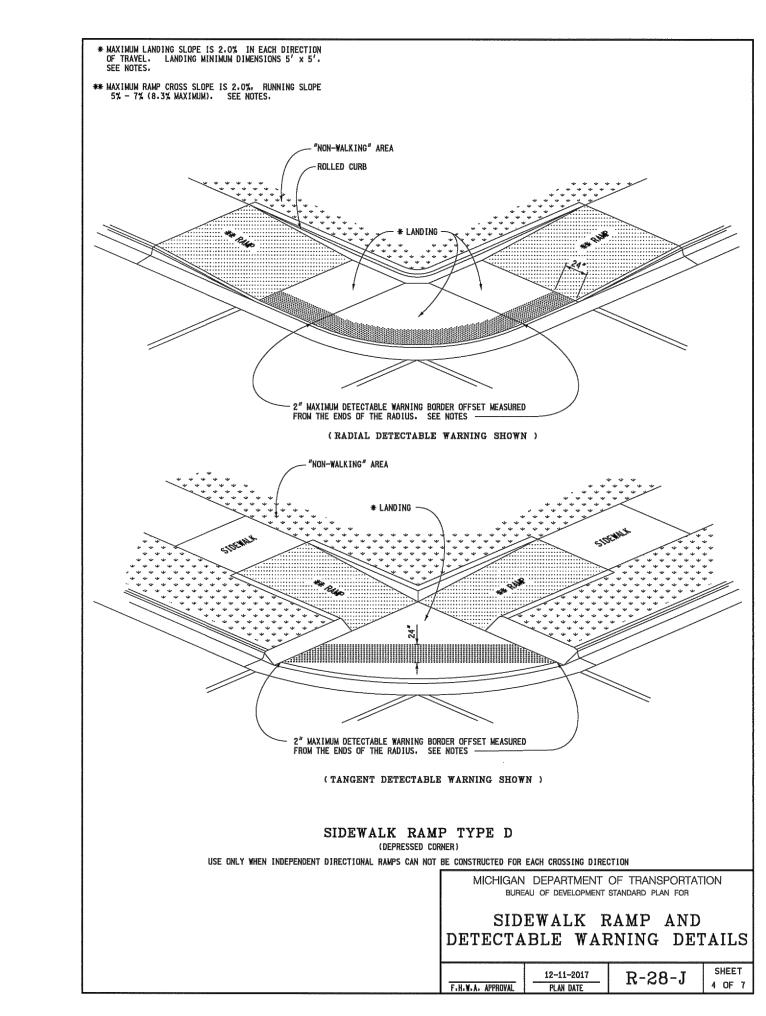


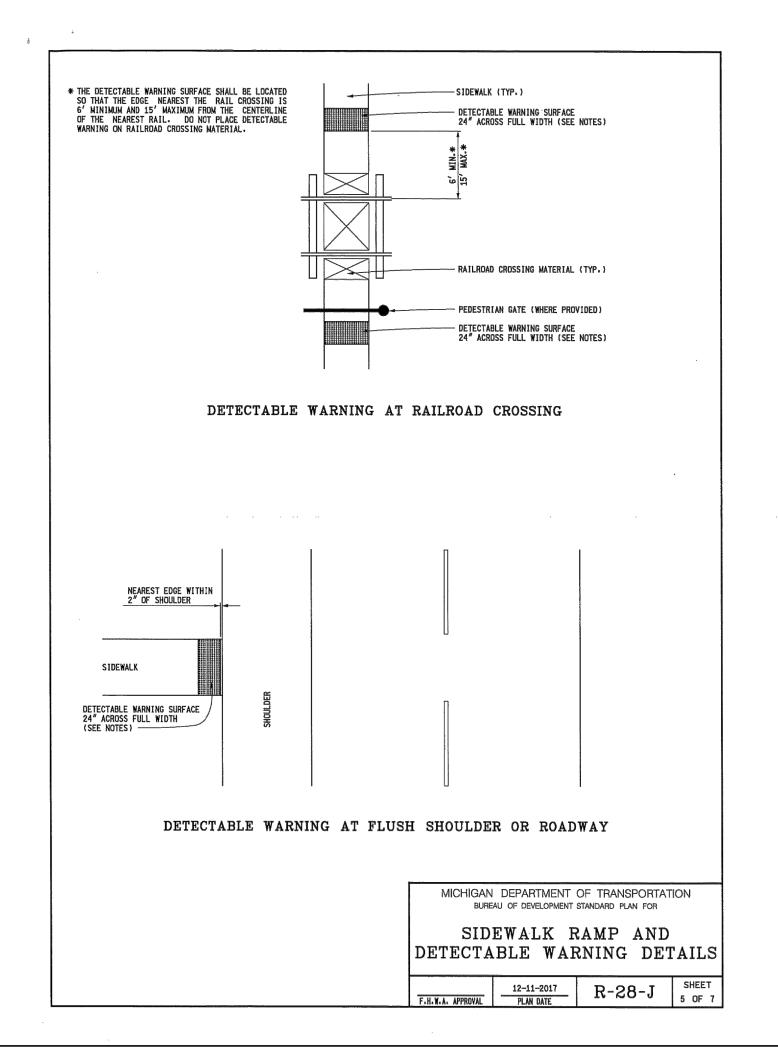


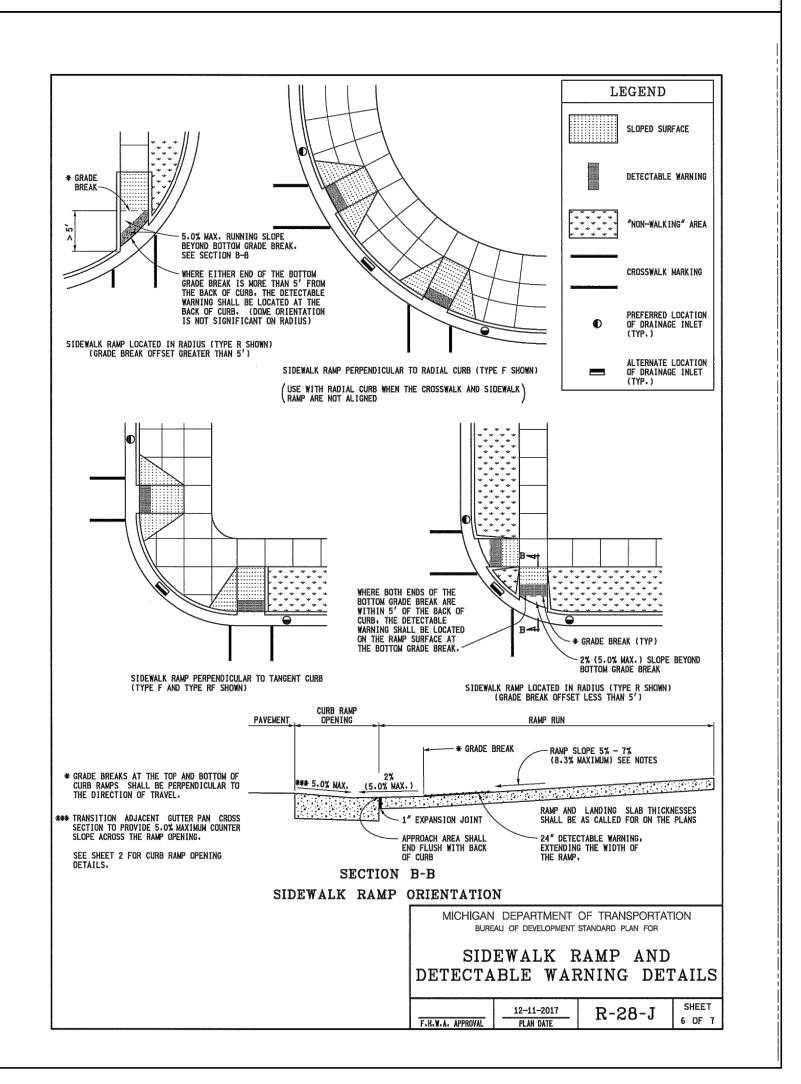












4 8 8 F S THE LOCATIONS AND ELEVATIONS OF EXISTING UNDERGROUND UTILITIES AS SHOWN ON THIS DRAWING ARE ONLY APPROXIMATE. NO GUARANTE EITHER EXPRESSED OR MPLIED AS TO THE COMPLETENESS OR ACCURACY THEREOF. THE CONTRACTOR SHALL BE EXCLUSIVELY RESPONSIBL FOR DETERMINING THE EXACT UTILITY LOCATIONS A ELEVATIONS PRIOR TO THE START OF CONSTRUCTIONS PRIOR TO THE START OF CONSTRUCTIONS. THIS DRAWING AND DESIGN ARE THE PROPERTY OF PEA, INC. THEY ARE SUBMITTED ON THE CONDITION THAT THEY ARE NOT TO BE USED, REPRODUCED, OR COPIED, IN WHOLE OR IN PART, OR USED FOR FURNISHING INFORMATION TO OTHERS, WITHOUT THE PRIOR WRITTEN CONSENT OF PEA, INC. ALL COMMON LAW RIGHTS OF COPYRIGHT AND OTHERWISE ARE HEREBY SPECIFICALLY RESERVED. @ 2019 PEA, INC. CONSTRUCTION CONTRACTOR AGREES THAT IN ACCORDANCE WITH GENERALLY ACCEPTED CONSTRUCTION PRACTICES, CONSTRUCTION CONTRACTOR WILL BE REQUIRED TO ASSUME SOLE AND COMPLETE RESPONSIBILITY FOR JOB SITE CONDITIONS DURING THE COURSE OF CONSTRUCTION OF THE PROJECT, INCLUDING SAFETY OF ALL PERSON AND PROPERTY; THAT THIS REQUIREMENT SHALL BE MADE TO APPLY CONTINUOUSLY AND NOT BE LIMITED TO NORMAL WORKING HOURS, AND CONSTRUCTION CONTRACTOR FURTHER AGREES TO DEFEND, INDEMNIFY AND HOLD DESIGN PROFESSIONAL HARMLESS FROM ANY AND ALL LIABILITY, REAL OR ALLEGED, IN CONNECTION WITH THE PERFORMANCE OF WORK ON THIS PROJECT EXCEPTING LIABILITY ARISING FROM THE SOLE NEGLIGENCE OF THE DESIG PROFESSIONAL. **3 FULL WORKING DAYS BEFORE YOU DIG CALL** Know what's below Call before you dig IISS DIG System, Inc. 1-800-482-7171 www.missdig.org PEA, Inc. 2430 Rochester Ct., Ste. 100 Troy, MI 48083-1872 t: 248.689.9090 f: 248.689.1044 www.peainc.com



BUILDING COMPANY RY NOTES AND INTERPRETATION OF SECTION OF SE WOLVERINE

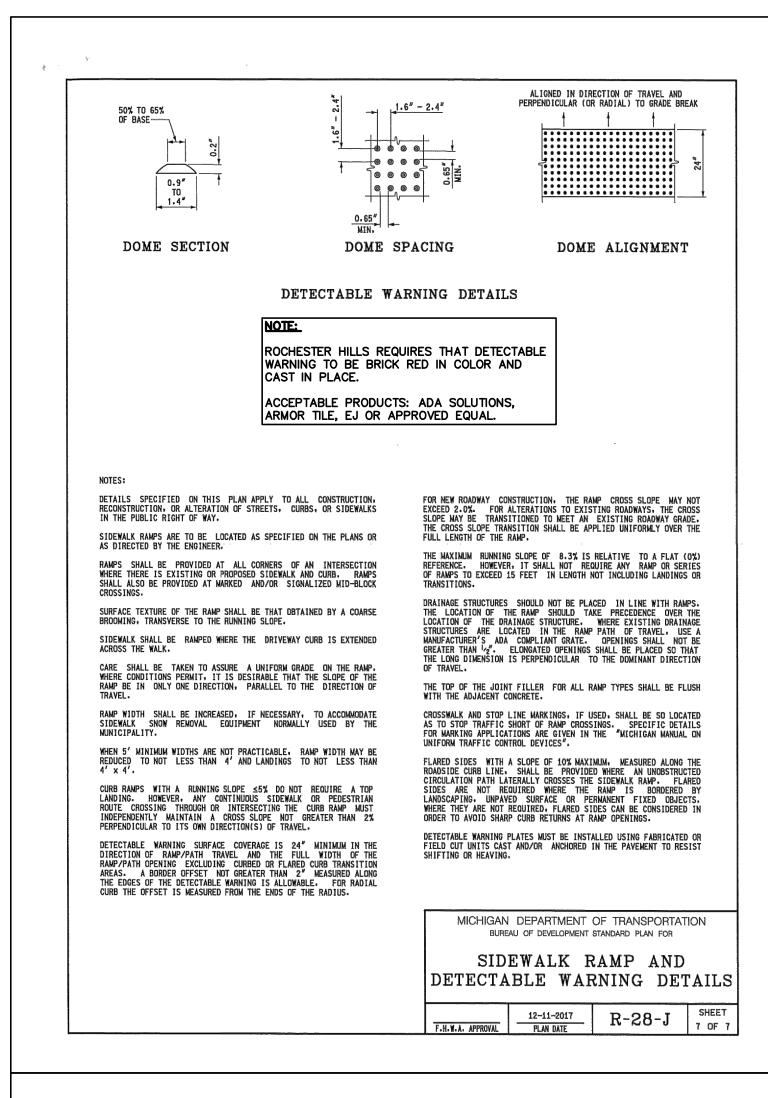
SCALE: 1" = 40'

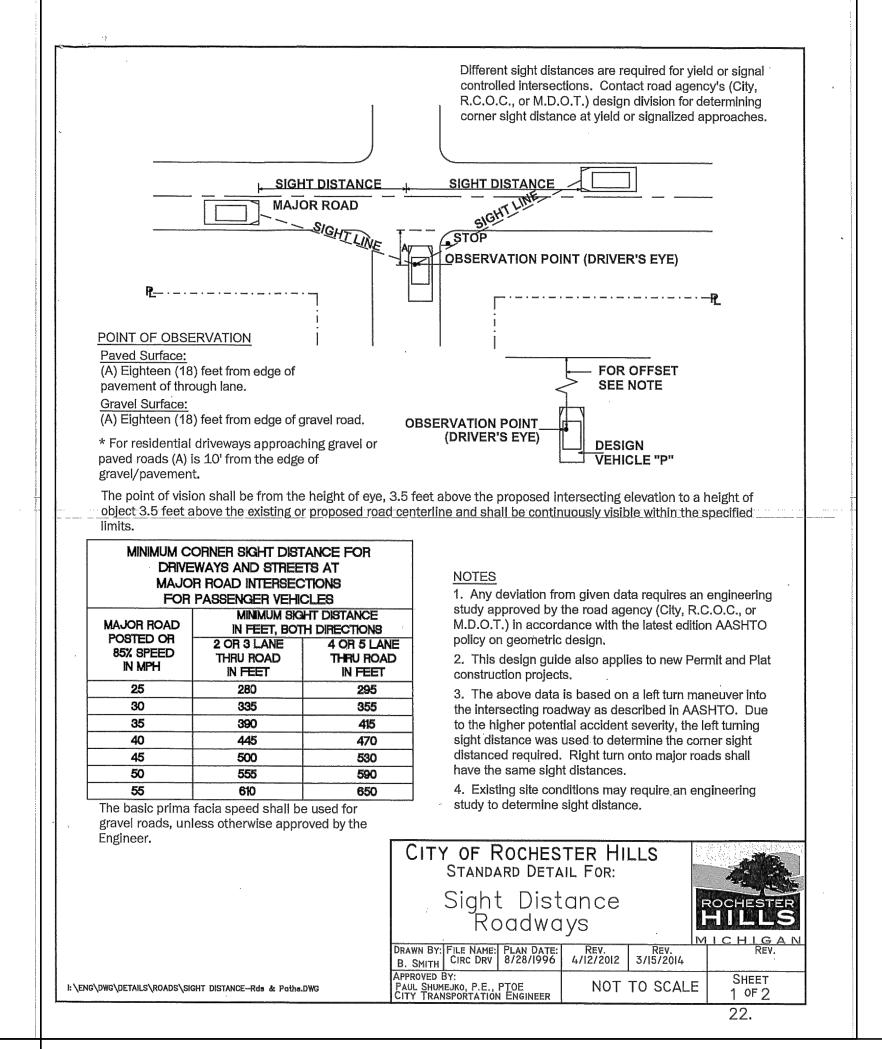
CITY FILE #19-033, SECTION 14 DRAWING NUMBER:

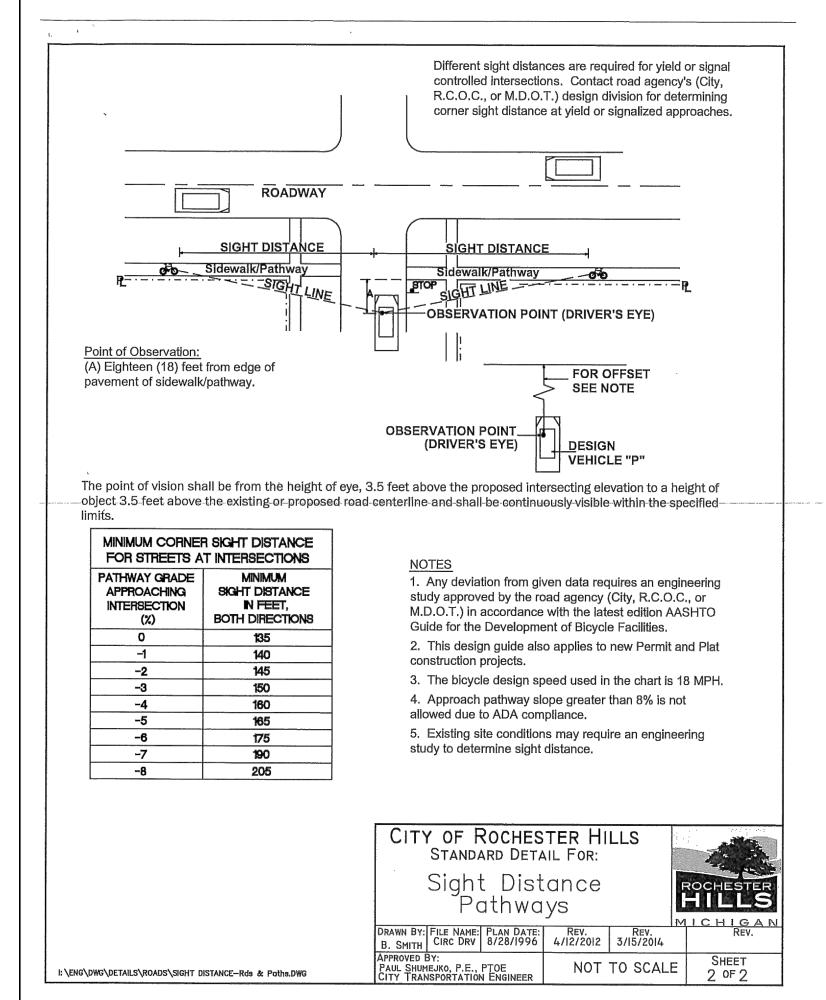
ORIGINAL ISSUE DATE:

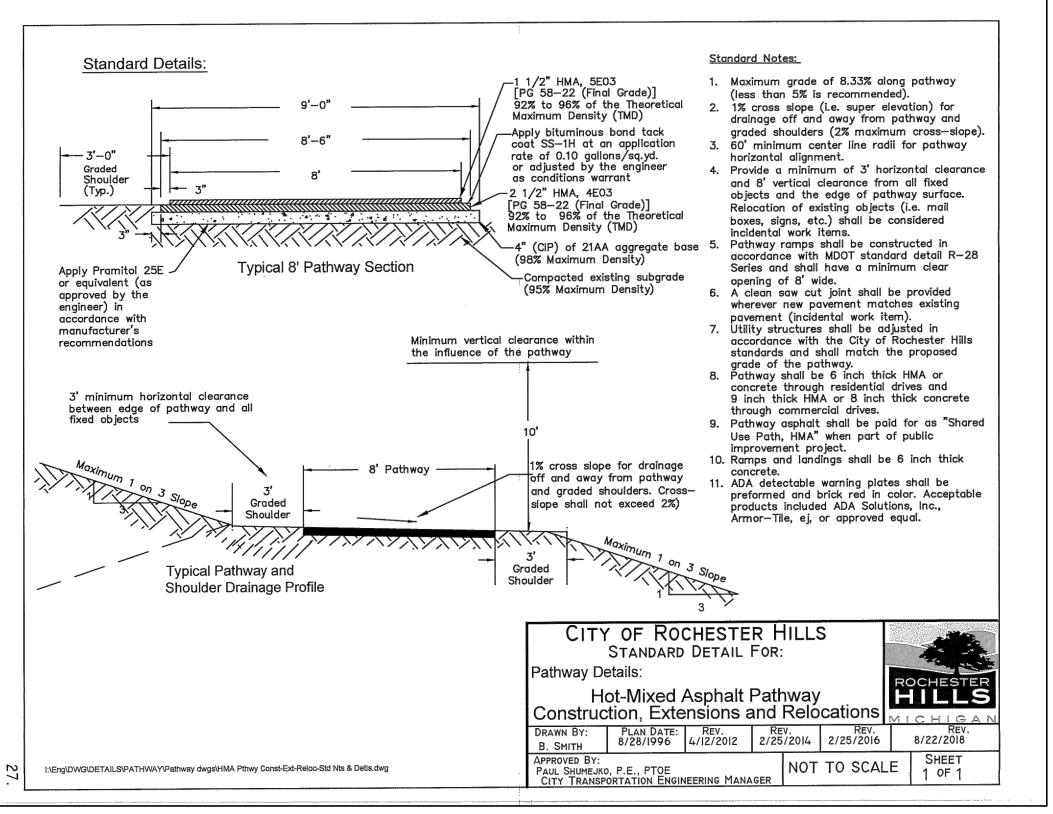
PEA JOB NO. 2018-423

AUGUST 6, 2019










4 m v - 2

THE LOCATIONS AND ELEVATIONS OF EXISTING UNDERGROUND UTILITIES AS SHOWN ON THIS DRAWING ARE ONLY APPROXIMATE. NO GUARANTE EITHER EXPRESSED OR IMPLIED AS TO THE COMPLETENESS OR ACCURACY THEREOF. THE CONTRACTOR SHALL BE EXACT UTILITY LOCATIONS A ELEVATIONS PRIOR TO THE START OF CONSTRUCTION THIS DRAWING AND DESIGN ARE THE PROPERTY OF PEA, INC. THEY ARE SUBMITTED ON THE CONDITION THAT THEY ARE NOT TO BE USED, REPRODUCED, OR COPIED, IN WHOLE OR IN PART, OR USED FOR FURNISHING INFORMATION TO OTHERS, WITHOUT THE PRIOR WRITTEN CONSENT OF PEA, INC. ALL COMMON LAW RIGHTS OF COPYRIGHT AND OTHERWISE ARE HEREBY SPECIFICALLY RESERVED. © 2019 PEA, INC. CONSTRUCTION CONTRACTOR AGREES THAT IN ACCORDANCE WITH GENERALLY ACCEPTED CONSTRUCTION PRACTICES, CONSTRUCTION CONTRACTOR WILL BE REQUIRED TO ASSUME SOLE AND COMPLETE RESPONSIBILITY FOR JOB SITE AND COMPLETE RESPONSIBILITY FOR JOB SITE CONDITIONS DURING THE COURSE OF CONSTRUCTION OF THE PROJECT, INCLUDING SAFETY OF ALL PERSON AND PROPERTY; THAT THIS REQUIREMENT SHALL BE MADE TO APPLY CONTINUOUSLY AND NOT BE LIMITED TO NORMAL WORKING HOURS, AND CONSTRUCTION CONTRACTOR FURTHER AGREES TO DEFEND, INDEMNIFY AND HOLD DESIGN PROFESSIONAL HARMLESS FROM ANY AND ALL LIABILITY, REAL OR ALLEGED, IN CONNECTION WITH THE PERFORMANCE OF WORK ON THIS PROJECT EXCEPTING LIABILITY ARISING FROM THE SOLE NEGLIGENCE OF THE DESIG PROFESSIONAL.

3 FULL WORKING DAYS BEFORE YOU DIG CALL Know what's **below** Call before you dig IISS D**I**G System, Inc.

1-800-482-7171 www.missdig.org



PEA, Inc. 2430 Rochester Ct., Ste. 100 Troy, MI 48083-1872 t: 248.689.9090 f: 248.689.1044

www.peainc.com COMPAN BUILDING WOLVERINE

ORIGINAL ISSUE DATE: AUGUST 6, 2019 PEA JOB NO. 2018-423

SCALE: 1" = 40'