EXHIBIT A

LEGAL DESCRIPTION: HALF RIGHT-OF-WAY

Belle Cone Gardens No 1 Subdivision, as recorded in Liber 45, Page 37, Oakland County Register of Deeds, being more particularly described as: The easterly 30 feet of Samuel Ave (60 feet wide) north of Alice Ave (now Alsdorf Ave, 86 feet wide).

LEGAL DESCRIPTION: PRIVATE UTILITY EASEMENT

A 20-foot easement centered on the existing utility pole line being more particularly described as follows:

Commencing at the southwest corner of Lot #122 in the "Belle Cone Gardens No 1" subdivision, a part of the west 1/2 of Section 33, T.3N., R.11E., Avon Township (now City of Rochester Hills), Oakland County, Michigan, as recorded in Liber 45, Page 6, Oakland County Records; thence N00°10'30"W 155.13 feet to the point of beginning; thence N84°36'36"W 30.14 feet to the point of ending.

City of Rochester Hills

Department of Public Services 1000 Rochester Hills Drive Rochester Hills, MI 48309 Ph: 248.656.4640 Sheet Title

LEGAL DESCRIPTIONS

City File #

SAMUEL AVE ROW VAC.

3/5/2020

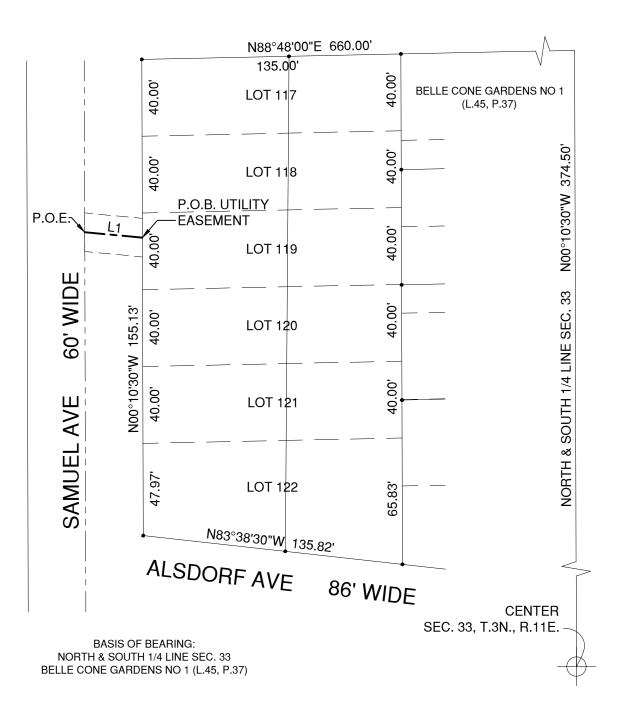
Scale

NOT TO SCALE

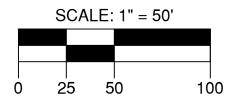
Sheet

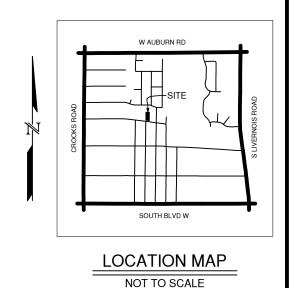
_

EXHIBIT B



LINE TABLE		
NO.	BEARING	DISTANCE
1	N84°36'36"W	30.14'





City of Rochester Hills

Department of Public Services 1000 Rochester Hills Drive Rochester Hills, MI 48309 Ph: 248.656.4640

Sheet Title

PRIVATE UTILITY **EASEMENT**

City File #

SAMUEL AVE ROW VAC

3/5/2020

1"=50'

Sheet