



SITE DATA:

ТЕМ	
ZONING	PUD
SITE AREA	
Gross Site Area	25.755 Acres
Existing ROW	+/- 0.263 Acre
Euture ROW	+/- 0.216 Acre
Net Site Area (Excluding ROW)	+/- 25.492 Acre
Net Site Area (Excluding Future ROW)	+/- 25.276 Acre
DENSITY (Gross)	+/- 6.50 DU/Ac
Harvard Place (Total Number of Units)	122
SETBACKS	
Front Yard	25
Minimum Separation Between Units	15
Rear Yard Varies	30, 35, & 40
Minimum Rear Yard Separation Between Units	45
Setback from Public R.O.W.	50

DesignTeam

925 East Maple Road, #103 Birmingham, MI 48009

P: 248.224.5933

zenundesign2@gmail.com

^{*} MJC Companies 46600 Romeo Plank, Suite

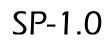
Macomb, Michigan 48313 PH: 586.263.1203 FAX: 586.263.5903

Project

Harvard Place Rochester Hills, Oakland County, Michigan

Designed/Drawn RLN/RGD Checked/Approved RLN Job # D002.2012 File Site Plan 2-24-13.dwg Issued For Date/Revisions 04/11/12Client Review04/17/12Preliminary PUD Approval07/27/12Preliminary PUD Approval12/10/12Final PUD Approval 1/11/13 Final PUD Approval 2/25/13 Final PUD Approval 3/28/13 Final PUD Approval 200 ¥ 🗕 **©**2012

Ξ.	Copyright 9201
SITE	Design Team
JBMITTED FOR SI	This Document and the subject matter contained therein is proprietary and is not to be used reproduced without the written permission of DesignTeam Limi
ž	
۳	Sheet

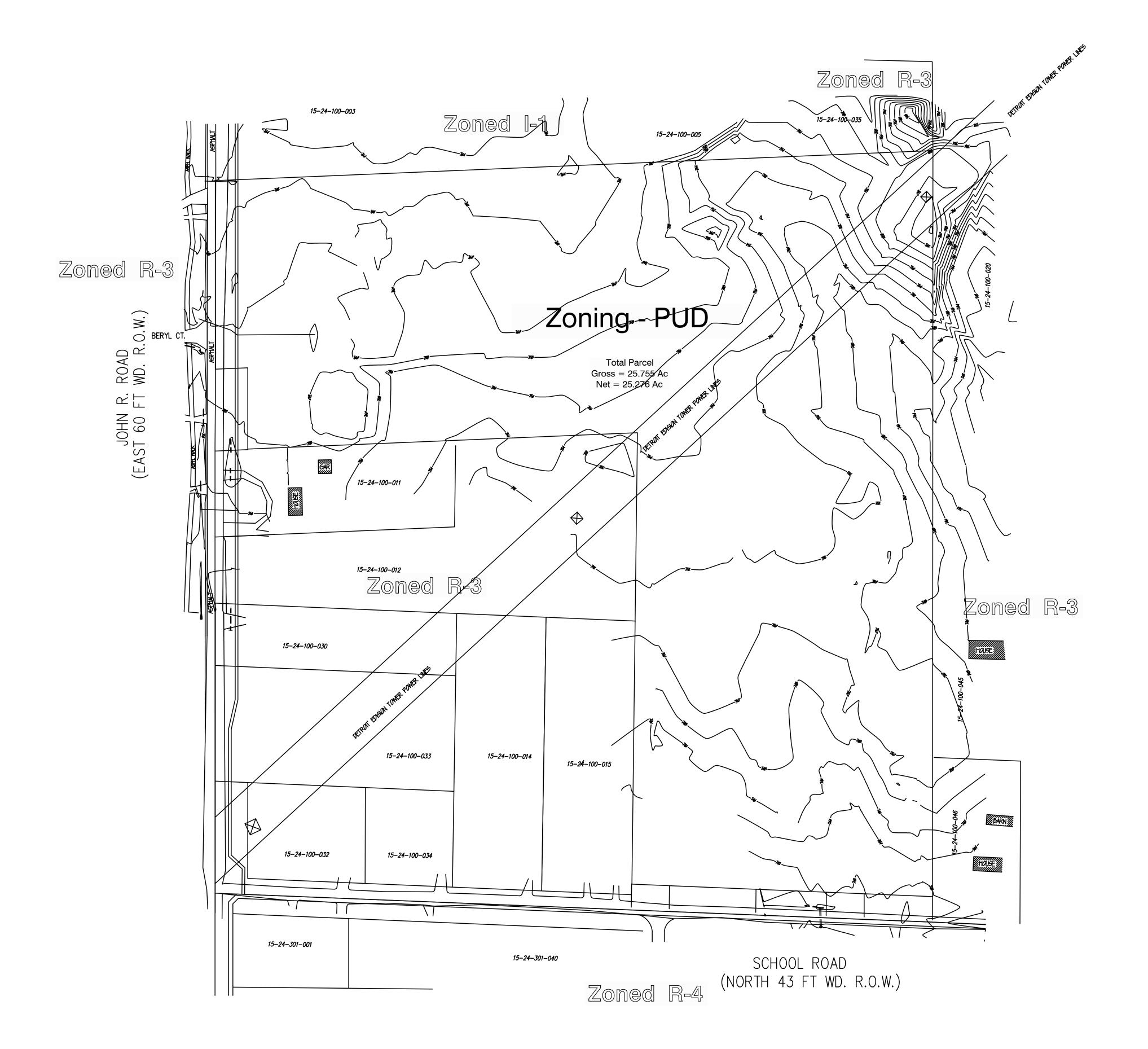


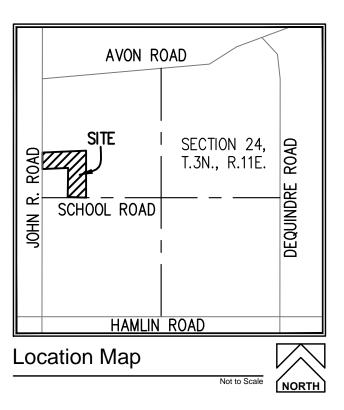


3 WORKING DAYS I BEFORE YOU DIG CALL MISS DIG 1-800-482-7171 I (TOLL FREE) 50 100

SCALE: 1"=100'-0"

Site Plan







Legal Description (Provided by MCS Associates, Inc.)

LEGAL DESCRIPTION: TOTAL PARCEL

Part of the NW 1/4 of Section 24, T.3N., R.11E., Rochester Hills, Oakland County, Michigan, being more particularly described as follows:

Beginning at a point which is S87'37'27"E 769.35 feet along the East-West 1/4 line of Section 24 and centerline of School Road (North 43 ft wd. R.O.W.) and N00'42'00"E 43.02 feet to the North R.O.W. line of School Road (North 43 ft wd. R.O.W.) from the West 1/4 corner of Section 24; thence continuing N00'42'00"E 833.35 feet; thence S87'36'01"W 720.03 feet to the East 60 ft R.O.W. line of John R. Road (East 60 ft wd. R.O.W.); thence N00'00'00"E 149.99 feet along said East 60 ft R.O.W. line of John R. Road (East 60 ft wd. R.O.W.); thence S87'36'24"W 60.05 feet to the West line of Section 24 and centerline of John R. Road (East 60 ft wd. R.O.W.); thence N00°00°00"E 348.00 feet along said West line of Section 24 and centerline of John R. Road (East 60 ft wd. R.O.W.); thence N87'36'06"E 1326.16 feet to the 1/8 line of Section 24; thence S00°01'42"W 1377.16 feet along said 1/8 line of Section 24, there S00°01'42"W 1377.16 feet along said 1/8 line of Section 24 to the North R.O.W. line of School Road (North 43 ft wd. R.O.W.); thence N87°37'27"W 555.59 feet along said North R.O.W. line of School Road (North 43 ft wd. R.O.W.) to the Point of Beginning. Containing 1,121,893 square feet --- 25.755 acres.

Subject to the rights of the public and any governmental unit in any part thereof taken, used or deeded for street, road or highway purposes.

NOTE: NET ACREAGES ARE CALCULATED TO THE PROPOSED 60 FT R.O.W. OF JOHN R. ROAD, AND THE EXISTING 43 FT R.O.W. OF SCHOOL ROAD.

DesignTeam + 925 East Maple Road, #103 Birmingham, MI 48009

P: 248.224.5933

zenundesign2@gmail.com

MJC Companies 46600 Romeo Plank, Suite 5 Macomb, Michigan 48313 PH: 586.263.1203 FAX: 586.263.5903

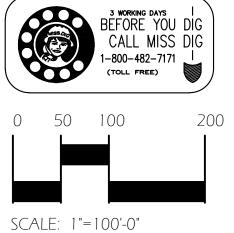
Project

Harvard Place Rochester Hills, Oakland County, Michigan

Designed/Drawn	RLN/RGD
Checked/Approve	ed RLN
Job # D002.201	2
File Zone 2-23-	-13.dwg
Date/Revisions	Issued For
04/11/12	Client Review
<u>04/17/12 P</u>	reliminary PUD Approval
07/27/12 P	reliminary PUD Approval
12/10/12 F	inal PUD Approval
1/11/13 F	inal PUD Approval
2/25/13 F	inal PUD Approval
3/28/13 F	inal PUD Approval
\sim	\sim
Copyright	©2012
Design Team	
This Document matter containe	and the subject d therein is

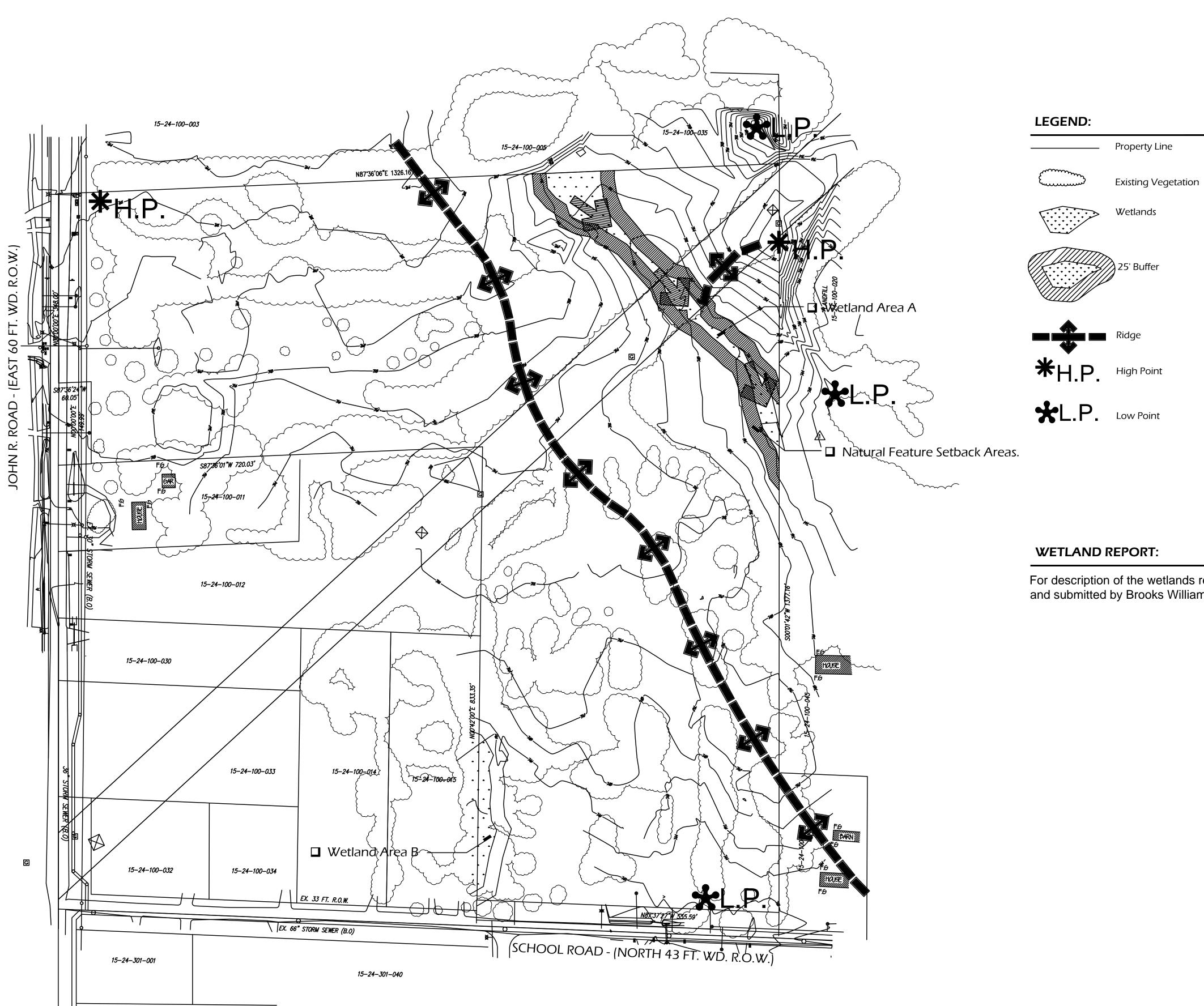
proprietary and is not to be used or reproduced without the written permission of DesignTeam Limited. Sheet

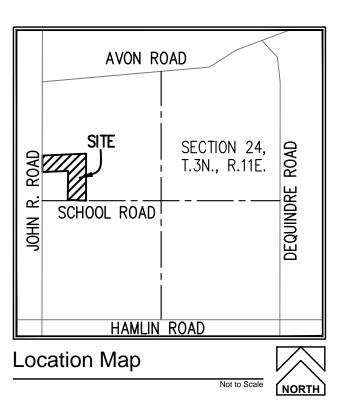




Zoning Plan







Design Team Landscape Architecture Urban Design

For description of the wetlands refer to report prepared and submitted by Brooks Williamsons and Associates.

DesignTeam 925 East Maple Road, #103 Birmingham, MI 48009

P: 248.224.5933

zenundesign2@gmail.com

MJC Companies 46600 Romeo Plank, Suite 5 Macomb, Michigan 48313 PH: 586.263.1203 FAX: 586.263.5903

Harvard Place Rochester Hills,

Project

Oakland County, Michigan

Designed/Drawn	RLN/RGD
Checked/Approve	ed RLN
Job # D002.2012	2
File NF 2-24-1	3.dwg
Date/Revisions	Issued For
04/11/12	Client Revie
<u>04/17/12 P</u>	reliminary PUD Approv
07/27/12 P	reliminary PUD Approv
12/10/12 Fi	inal PUD Approval
1/11/13 Fi	inal PUD Approval
2/25/13 Fi	inal PUD Approval
3/28/13 Fi	inal PUD Approval
$\overline{\ }$	
Comuniculat	©2012
Copyright DesignTeam	-2012
•	and the subject
matter containe	
proprietary and	is not to be used or

reproduced without the written permission of DesignTeam Limited. Sheet



50

NORTH

3 WORKING DAYS I BEFORE YOU DIG CALL MISS DIG 1-800-482-7171 I (TOLL FREE)

100

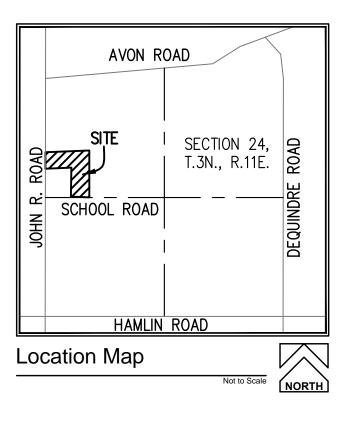
200



Open Space = ± 4.87 acres —

OPEN SPACE DATA:

ІТЕМ	
TOTAL SITE AREA	2
TOTAL OPEN SPACE	+





DesignTeam

925 East Maple Road, #103 Birmingham, MI 48009

P: 248.224.5933

zenundesign2@gmail.com

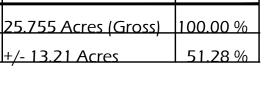
MJC Companies 46600 Romeo Plank, Suite 5 Macomb, Michigan 48313 PH: 586.263.1203 FAX: 586.263.5903

Project

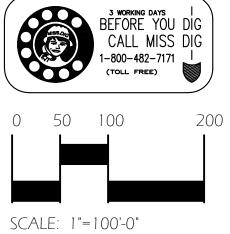
Harvard Place Rochester Hills, Oakland County, Michigan

Designed/Draw	n RLN/RGD
Checked/Appro	wed RLN
Job # D002.20)12
File Open Spac	ce 2—23—13.dwg.dwg
Date/Revisions	Issued For
04/11/12	Client Rev
<u>04/17/12</u> 07/27/12	Preliminary PUD Appro Preliminary PUD Appro
12/10/12	Final PUD Approval
1/11/13	Final PUD Approval
2/25/13	Final PUD Approval
3/28/13	Final PUD Approval
$\overline{\ }$	
Copyright	©2012
Design Team	
matter contain proprietary an	nt and the subject ned therein is nd is not to be used o ithout the written
	DesignTeam Limited

permission of DesignTeam Limited. Sheet







Open Space Plan

