

innovative by nature

City of Rochester Hills Green Space Advisory Board

Recommendation Report October 6, 2014



GSAB Members

2014 Citizen Representatives

Gerald Carvey, Chair	Dahlvin Peterson, Vice Chair
Richard Graham	Jayson Graves
Tim Gauthier	Samantha Phillips
Youth Representatives	

Shreya Reddy

Omar Ilyas

Thomas Dohr Sandra Niks Luke Fleer

Maura Losh

Staff Members

Kurt Dawson

Mike Hartner

<u>City Council Representative</u> Adam Kochenderfer

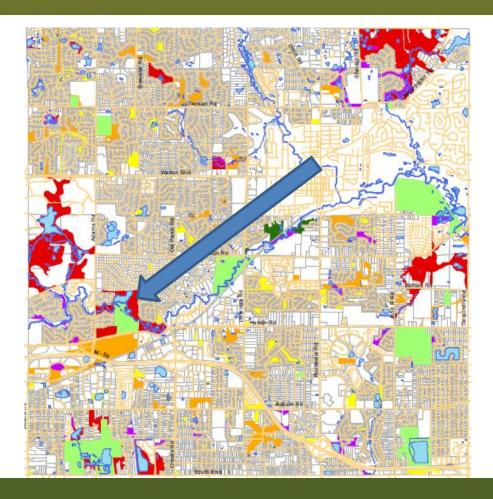


Green Space Advisory Board Natural Features Criteria

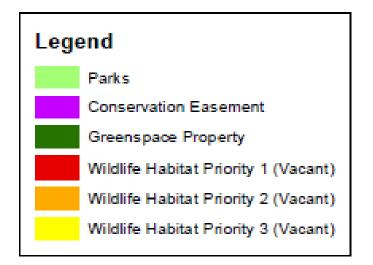
Water Resources	Habitat Protection	<u>Recreational / Historical</u> <u>Resources</u>	Other Factors	Adverse Factors
Rivers, Streams, Ponds and Lakes	Wildlife Habitat	Clinton River and other Greenway Corridor	Other Unique Factors	Environmental Hazards
Wetlands	Woodlands	Adjacency / Connectivity	Market Value Considerations	Higher than "Market Value" costs
Floodplains		Passive Recreation	Development Risk	Any Unique Detractors
		Historical / Cultural	Steep Slopes	
		Community Planning	Size of Property	

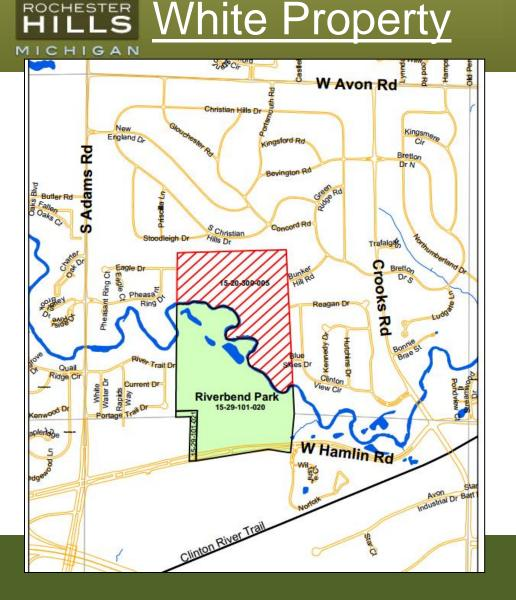


White Property



Natural Features Inventory Priority 1, 2 & 3 Green Space Areas





- Clinton River, Riverbend Park and Hamlin Road to the South
- West side of Christian Hills sub and Avon Road to the North
- Between Adams and Crooks Roads





Riverbend Park





White Property Profile

Parcel #	15-20-300-005
Size	50+ Acres
Wildlife Habitat	Priority 1
Wetlands	57% / 29 acres
Woodlands	99% / 50 Acres
Steep Slopes	Significant
Location	Adjacent to Clinton River and Riverbend Park

• The GSAB has visited this property with the City's Naturalist, Lance Devoe to evaluate the natural features in person



- Significant impact due to it's large size
- Opportunity for connectivity with Riverbend Park
- Direct connection with the Clinton River
- Steep Slopes
- High quality wetlands
- Rare and old-growth tree canopy
- Wonderful wildlife habitat
- Important piece of the Oakland County Green Infrastructure vision





- Over the years, several developers have been interested in developing this property for homes or condos
- Property owners are looking to sell
- This parcel is a good fit with the intent of the Green Space Millage approved as approved by the voters:
 - Protection of water resources, habitat protection, woodlands, recreational value and natural features
 - Connectivity with other resources such as the Clinton River and Riverbend Park



Recommendations

GSAB recommends the White parcel for preservation by the City through acquisition under the Green Space Millage





Thank You for support in protecting our green spaces!

- City Council
- Mayor Barnett
- City Staff